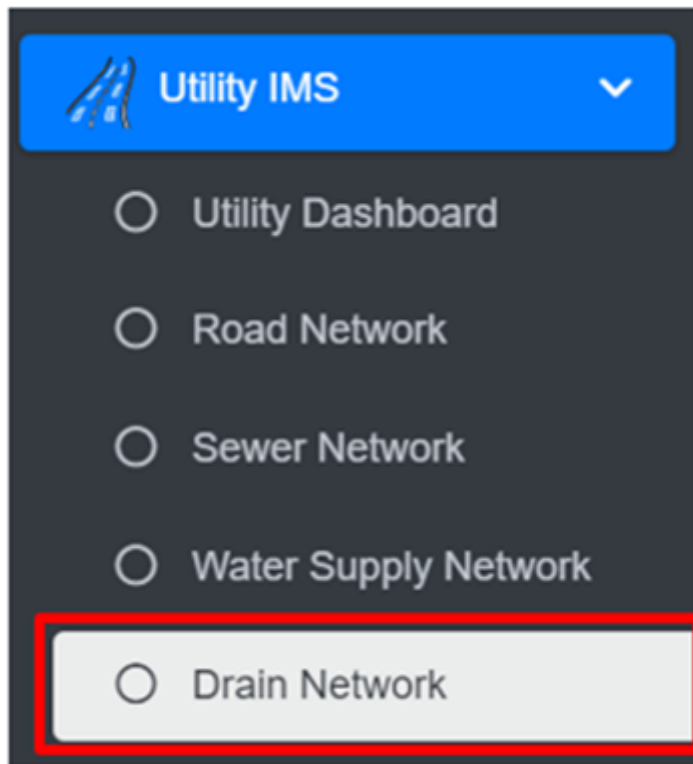


14.5 Drain Network

The **Drain Network** Sub-Module maintains the information regarding the Drain networks of the city.

14.5.1 Navigate to Drain Network

- Open the sidebar and click on '**Utility IMS**' to expand.
- Select the **Drain Network**



- This redirect to **Drain Network**

Overview:

The Drain Network Page lists all the records stored in the module and provides different Filters, Actions and Tools that can be used according to the requirements. For more details (refer to section 5 Filters, section 6 Actions and section 8 Tools).

Drain Network

Export to CSVExport to Shape FileExport to KML

Show Filter

Show 10 entries


























Code	Road Code	Surface Type	Cover Type	Width (mm)	Length (m)	Treatment Plant	Actions
D000005	R000054	Unlined	Closed	100.00	288.37	Municipality FSTP	    
D000004	R002108	Lined	Closed	300.00	301.62	Municipality FSTP	    
D000003	R000383	Lined	Open	200.00	157.42	Municipality FSTP	    
D000002	R000019	Unlined	Closed	200.00	473.96	Municipality FSTP	    
D000001	R000054	Lined	Open	200.00	275.06	Municipality FSTP	    

Figure 14- 12 List of Drain Network

Note:

- Deletion of drain data is not permitted when it is associated with building data.